
## **Rivers**



#### **Across**

- describes how wide a river is near its source
- 4. a barrier built to hold back water
- 5. where the river joins the sea
- 7. a triangular shaped area formed where the river enters the sea
- 8. a small waterway which flows into a main river
- 11. a flat area of land which can flood if the river rises (5,5)
- 12. a wide area of water
- 13. the wearing away of the bed or banks of a river
- 15. a man made waterway often with locks
- 20. a man made construction built to store a large amount of water
- 21. narrow opening between two hill which a stream can flow through

### **Down**

- 1. water drops down this
- 3. describes how wide a river is near its mouth
- 5. a bend or loop in a river
- a narrow water way where water flows quickly
- 9. the side of a river
- 10. direction a river flows
- 14. where the water in a river flows into
- 15. where two rivers join together
- 16. type of lake formed when a large meander is by passed
- 17. where a river starts
- 18. water bubbles up from out of the ground
- 19. the bottom of a river


Name \_\_\_\_\_

## **Rivers**

S C S В D Η M Ν Η Α C Q T D M Α Ε S R E R V 0 R R D R Α K Ε Η T M P Ε L F X W X Ν Ν M 0 U T Н S A В N Α J N K В F R Q В 0 K В R 0 G T X В Ε W A Ε K G K M U 0 Ε Α S F E N E R D Α R G K Y 0 P C F M K U X Α K R F W S W Α В R 0 O Ν Ε P Α S Α G G В G Н Ε D T Α Ε Ε J Ε L D L В U T Α R W R W N Ε Y В Ε Ν N U C Ε P N M Н G Z 0 W Ν Н J D D O

| source    | confluence | mouth     | floodplain |
|-----------|------------|-----------|------------|
| sea       | meander    | tributary | waterfall  |
| delta     | lake       | spring    | bed        |
| stream    | bank       | erosion   | canal      |
| reservoir | dam        | gorge     | oxbow      |
| narrow    | wide       | downhill  |            |

### **Rivers**



### **Across**


- 2. describes how wide a river is near its source
- 4. a barrier built to hold back water
- 5. where the river joins the sea
- 7. a triangular shaped area formed where the river enters the sea
- 8. a small waterway which flows into a main river
- 11. a flat area of land which can flood if the river rises (5,5)
- 12. a wide area of water
- 13. the wearing away of the bed or banks of a river
- a man made waterway often with locks
- 20. a man made construction built to store a large amount of water
- 21. narrow opening between two hill which a stream can flow through

### **Down**

- 1. water drops down this
- 3. describes how wide a river is near its mouth
- 5. a bend or loop in a river
- 6. a narrow water way where water flows quickly
- 9. the side of a river
- 10. direction a river flows
- 14. where the water in a river flows into
- 15. where two rivers join together
- 16. type of lake formed when a large meander is by passed
- 17. where a river starts
- 18. water bubbles up from out of the ground
- 19. the bottom of a river

Name \_\_\_\_\_\_

# **Rivers**



| source    | confluence | mouth     | floodplain |
|-----------|------------|-----------|------------|
| sea       | meander    | tributary | waterfall  |
| delta     | lake       | spring    | bed        |
| stream    | bank       | erosion   | canal      |
| reservoir | dam        | gorge     | oxbow      |
| narrow    | wide       | downhill  |            |